036794 110115

STATE OF TEXAS

COUNTIES OF SAN AUGUSTINE, NACOGDOCHES, AND SABINE

## PARTIAL ASSIGNMENT OF OIL AND GAS LEASES

This Partial Assignment of Oil and Gas Leases (this "Assignment") is made by **ENCANA OIL & GAS (USA) INC.,** a Delaware corporation ("Encana") to **EXXON MOBIL CORPORATION,** a New Jersey corporation ("Assignee"), to be effective as of the 14<sup>th</sup> day of May, 2010 (the "Effective Date").

- 1. <u>Assignment.</u> In consideration of the payment of TEN DOLLARS (\$10.00) and other valuable consideration, the receipt and sufficiency of which are hereby acknowledged, Encana hereby sells, conveys, transfers, assigns, and delivers to Assignee, effective as of the Effective Date, an undivided twenty-five percent (25%) right, title and interest in and to the following property (collectively, the "Assets"):
  - (a) all interests related to the oil, gas and mineral leases described in Exhibit A, including, but not limited to, all working, royalty, overriding royalty, production payment, and other leasehold interests, insofar and only insofar as such oil and gas leases cover and affect the lands and depths (provided that, if no depths are specifically identified, then all depths are included) described in Exhibit A (collectively, but only to the extent so conveyed, the "Leases");
  - (b) all oil, condensate, natural gas, salt water disposal and water wells associated with the Leases or lands pooled or unitized therewith, to the extent those wells are described on Exhibit A, whether producing, operating, shut-in or temporarily abandoned (the "Wells");
  - (c) all other real property interests and other rights associated with the Leases or Wells, including mineral interests, surface owned in fee, easements, water rights and interests in lands pooled or unitized with the Leases;
  - (d) all severed crude oil, natural gas, casinghead gas, drip gasoline, natural gasoline, petroleum, natural gas liquids, condensate, carbon dioxide and other hydrocarbons and other minerals or materials of every kind and description produced from the Wells, and either (i) in pipelines on the Effective Date or (ii) sold on or after the Effective Date and all proceeds attributable thereto;
  - (e) all right-of-way agreements, easements and other agreements relating to the use or ownership of surface properties that are used or held for use for flow lines or any other purpose in connection with the production of oil, gas or other hydrocarbons from the Wells;
  - (f) all equipment, fixtures and physical facilities of every type and description associated with the Leases and/or Wells;

- (g) all Midstream Facilities (as defined in the Exploration Agreement referred to below), to the extent acquired or built and paid for by both parties, including but not limited to, equipment, tanks, pipe, rights of way, treating facilities and all other costs and expenses required to connect and tie in the Wells to a gas sales line;
- (h) those certain contracts, commitments, agreements, and arrangements that relate to the Leases and/or Wells; and
- (i) those franchises, licenses, permits, approvals, consents, certificates and other authorizations and other rights granted by governmental authorities and all certificates of convenience or necessity, immunities, privileges, grants and other rights, that relate to the Assets or the ownership or operation of any thereof (the "Permits").
- <u>2.</u> <u>Reservation.</u> Encana reserves to itself, and there is hereby excluded from this Assignment, all rights in the oil and gas leases described on Exhibit A, other than that portion specifically conveyed hereby.
- 3. Assumption. Assignee hereby assumes its proportionate share of all of the costs, obligations and liabilities of Encana that relate to the Assets, including, without limitation, the terms, conditions and obligations of all agreements and contracts, including, but not limited to, all unit agreements, all joint operating agreements, all pooling agreements, all communitization agreements, oil and gas sales contracts, all gas processing agreements, all easements and rights-ofway, and all lease burdens (including, but not limited to, royalties, overriding royalty interests, production payments, net profits interests, carried working interests or similar burdens) that are recorded in the real property records of the above referenced county as of July 1, 2009 or as may have been subsequently agreed to by Assignor and Assignee under the Exploration Agreement (as defined below). Assignee also hereby assumes liability for its proportionate share of the costs of plugging and abandoning the Wells and all other wells drilled on the Leases by the parties hereto.
- 4. Exception to Conveyance. This Assignment does not operate to assign any Lease or real property requiring consent of the lessor or any third party to assign, if such consent has not been obtained as of the date of this Assignment; provided, however, that once such consent is obtained, such portion of such Lease or real property will be automatically vested in Assignee, without further action by Assignee or EnCana.
- <u>5.</u> <u>Warranty of Title.</u> EnCana warrants title to the Assets by, through or under Encana or its affiliates but not otherwise, and EnCana will defend the Assets as to EnCana and its successors and assigns against any claims so arising.
- <u>6.</u> <u>Jagger Exploration Agreement.</u> This Assignment is made subject to that certain Jagger Exploration Agreement between Encana and Assignee dated September 24, 2009 (the "Exploration Agreement"). In the event of conflict between the terms of the Exploration Agreement and the terms of this Assignment, the Exploration Agreement will control over this Assignment.
  - 7. <u>Disclaimers.</u>

- (a) Encana and Assignee agree that to the extent required by applicable law to be operative, the disclaimers of certain warranties contained in this <u>Section 7</u> are "conspicuous" disclaimers for the purposes of any applicable law.
- (b) OTHER THAN THE SPECIAL WARRANTY OF TITLE SET FORTH IN SECTION 5, ENCANA IS CONVEYING TO ASSIGNEE, AND ASSIGNEE IS ACCEPTING, THE ASSETS "AS IS," "WHERE IS," AND "WITH ALL FAULTS," AND ASSIGNEE IS ASSUMING ALL RISK WITH RESPECT TO THE ASSETS.
- <u>8.</u> <u>Further Assurance.</u> The parties hereto covenant and agree that they will execute such further instruments and documents as may be necessary to effectuate and carry out the transaction contemplated by this Assignment
  - 9. Addresses. The parties have places of business at the following addresses:

EnCana:

Encana Oil & Gas (USA) Inc. 14001

N. Dallas Pkwy., Suite 1100 Dallas,

TX 75240

Assignee:

Exxon Mobil Corporation

c/o ExxonMobil Exploration Company

CORP GP8-367 P.O. Box 4778

Houston, Texas 77210-4778

- 10. GOVERNING LAW. THIS ASSIGNMENT AND THE LEGAL RELATIONS BETWEEN ENCANA AND ASSIGNEE HEREUNDER SHALL BE GOVERNED BY AND CONSTRUED IN ACCORDANCE WITH THE LAWS OF THE STATE OF TEXAS WITHOUT REGARD TO THE PRINCIPLES OF CONFLICTS OF LAWS.
- 11. Exhibits. All exhibits and schedules attached hereto are hereby made a part hereof and incorporated herein by this reference. References in such exhibits to instruments on file in the public records are notice of such instruments for all purposes. Unless provided otherwise, all recording references in such exhibits are to the appropriate records of the counties in which the Assets are located.
- 12. Successors and Assigns; Counterparts. This Assignment is binding upon and inures to the benefit of the respective successors and assigns of Encana and Assignee, and maybe executed in a number of identical counterparts, each of which for all purposes is to be deemed as original, and all of which constitute, collectively, one instrument.

[REMAINDER OF THIS PAGE INTENTIONALLY LEFT BLANK]

IN WITNESS WHEREOF, the parties hereto have caused this instrument to be duly executed on this  $30^{th}$  day of December, 2010, but effective for all purposes as of the Effective Date.

ENCANA:

ENCANA OIL & GAS (USA)/INC

Mark A. Virant Attorney-in-Fact

ASSIGNEE:

EXXON MOBIL CORPORATION

By: Jeffrey D. McDonald
Title: Attorney-In-Fact

[ACKNOWLEDGMENTS ON FOLLOWING PAGE]

FILED FOR RECORD SAN AUGUSTINE COUNTY SAN AUGUSTINE, TEXAS

2011 JAN 18 AM 8 32

DIANA KOVAR COUNTY CLERK

BY But Bulley DEPUTY

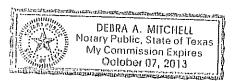
## ACKNOWLEDGMENTS

STATE OF TEXAS

COUNTY OF DALLAS

The foregoing instrument was acknowledged before me this HM day of Joinvary, 20 11 by Mark A. Virant, Attorney-in-Fact of ENCANA OIL & GAS (USA) INC., a Delaware corporation, on behalf of the corporation.

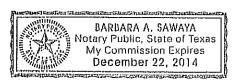
Notary Public, State of TEXAS



STATE OF TEXAS

COUNTY OF HARRIS

2011 The foregoing instrument was acknowledged before me this 13 day of January, 2010 by Jeffrey D McDonald, as 11-10 vney in Fact of EXXON MOBIL CORPORATION, a New Jersey corporation, on behalf of the corporation.



Sawaya Aslawaya Notary Public, State of TEXAS

EXHIBIT A ATTACHED TO AND MADE A PART OF THAT CERTAIN PARTIAL ASSIGNMENT OF OIL AND GAS LEASES DATED 12-15-2010 FROM ENCANA OIL & GAS (USA)
INC. TO EXXON MOBIL CORPORATION

## LEASES SUBJECT TO THIS ASSIGNMENT:

SAN AUGUSTINE	County Name																
886442.000	886440.001	886437.001	886436,000	886435.001	886434.000	886433.000	886432.001	B86431.001	886430.002	886430.001	886428.005	886428.004	886428.003	886428.002	886428.001	883849.004	Encana Lease Number
ESMON D RUSHING JR	BUTLER FAMILY TRUST	WILLIAM D LACY ET UX	JOHNNY D WATSON	RICHARD E DAILEY ET UX	DOROTHY D HALL	BYRON L SOWELL ET UX	GERALD SOWELL ET UX	E E BENEFIELD ET UX	TERESA SOWELL BROD	BYRON L SOWELL ET UX	CLARIS HINES COOPER	RODNEY GUIDRY	JEANETTE ROBIN	CLINT L HINES	CLEO P HINES	D L WALL ET UX	Lessor
ENCANA OIL & GAS (USA) INC	Lessee																
9/11/2008	9/4/2008	8/8/2008	9/9/2008	9/4/2008	9/9/2008	8/27/2008	9/25/2008	8/21/2008	8/27/2008	8/27/2008	9/5/2008	9/30/2008	9/30/2008	8/26/2008	8/26/2008	9/17/2008	Effective Date
126	126	125	126	126	126	126	126	126	126	126	126	126	126	126	126	126	Volume
51 44 8	567	535	534	562	564	537	551	553	539	538	320	528	527	321	319	536	Page
23479	23495	23471	23470	23491	23493	23473	23482	23483	23475	23474	23403	23465	23464	23404	23402	23472	Entry

ω	w	Ø	ω	ω	w	(n	(A	(n	(0	(n	(0	<b>(</b> 0	(n	(0	"	(0	(0		60	60
SAN AUGUSTINE																				
ĬŽ M	Ë	E E	m M	NE E	IN.	IN IN	IN IN	M M	INE INE	E Z	İ	IN III	N E		INE	CNE			IN E	E INE
886481.001	886480.004	886480.003	886480.002	886480.001	886479.000	886478.002	886478.001	886477.000	886476.000	886475.001	886474.000	886473.001	886452.001	886451.001	886450.000	886448.001	886447.000	886445.000	886444.001	886443.001
SANDRA W VANOVER	BENNY B COLLINS	HENRY W COLLINS	FRANCES C JONES	BUTLER FAMILY TRUST	CHARLES O WOODS	KATHRYN HANKS KILCREASE	KENNETH D HANKS	JANE ADKINS JUNIEL	ELMER E ADKINS	BJ BRADBERRY ET UX	ELWIN WATSON ET UX	JACK GARRETT	CURTIS DAILEY ET UX	LYNN D TARVER ET UX	RONALD V DAILEY	GUY B HUSBAND ET UX	JOEY T WOODS	JOSEPH B SOWELL	MARY JANE STRIPLING	EDWARD G LAND ET UX
ENCANA OIL & GAS (USA) INC	ENCANA OIL & GAS (USA) INC	ENCANA OIL & GAS (USA) INC	ENCANA OIL & GAS (USA) INC	ENCANA OIL & GAS (USA) INC	ENCANA OIL & GAS (USA) INC	ENCANA OIL & GAS (USA) INC	ENCANA OIL & GAS (USA) INC	ENCANA OIL & GAS (USA) INC	ENCANA OIL & GAS (USA) INC	ENCANA OIL & GAS (USA) INC	ENCANA OIL & GAS (USA) INC	ENCANA OIL & GAS (USA) INC	ENCANA OIL & GAS (USA) INC	ENCANA OIL & GAS (USA) INC	ENCANA OIL & GAS (USA) INC	ENCANA OIL & GAS (USA) INC	ENCANA OIL & GAS (USA) INC	ENCANA OIL & GAS (USA) INC	ENCANA OIL & GAS (USA) INC	ENCANA OIL & GAS (USA) INC
9/25/2008	9/29/2008	9/27/2008	10/8/2008	9/29/2008	9/25/2008	9/17/2008	9/17/2008	10/6/2008	10/6/2008	10/3/2008	10/22/2008	9/4/2008	8/15/2008	9/22/2008	8/28/2008	9/24/2008	9/3/2008	10/2/2008	9/4/2008	9/8/2008
126	126	126	126	126	126	127	126	126	126	126	126	126	126	126	126	126	126	126	126	126
700	711	571	573	569	697	60	693	689	687	692	577	684	575	565	529	555 5	533	560	549	532
23542	23548	23497	23498	23496	23540	23578	23537	23534	23533	23536	23500	23530	23499	23494	23466	23484	23469	23489	23480	23468

"VOL 0337 PAGE 136

SAN AUGUSTINE	SAN AUGUSTINE	SAN AUGUSTINE	SAN AUGUSTINE	SAN AUGUSTINE	SAN AUGUSTINE	SAN AUGUSTINE	SAN AUGUSTINE	SAN AUGUSTINE	SAN AUGUSTINE	SAN AUGUSTINE	SAN AUGUSTINE	SAN AUGUSTINE	SAN AUGUSTINE	SAN AUGUSTINE	SAN AUGUSTINE	SAN AUGUSTINE	SAN AUGUSTINE	SAN AUGUSTINE	SAN AUGUSTINE	SAN AUGUSTINE
887341.000				887340.000	887338.002	887338,001	887330.002	887330.001	887326.003	887326.002	887326.001	887318.000	887317.002	887317.001	887315.000	886484,000	886483.001	886482,000	886481.003	886481.002
SHANE A MCGOWN ET UX				JOE R DICKERSON ET AL	MARILYN CURL NELSON	BILL F MCGRAW	MARY ANN GRIFFIN	ALTON CHARLES ALFORD	EVELYN BRADBERRY ET AL	JOHNNY E EVETT ET AL	BURTIS E EVETT ET UX	CHARLES P THACKER ET UX	FORREST W LEWIS ET UX	CHARLES P THACKER ET UX	BJ BRADBERRY ET UX	PATRICIA L CORLEY	ALTON C ALFORD ET UX	EMMA SUE HANKS JAYNES	CHARLIE FAYE WOODS	CHARLES OREN WOODS
ENCANA OIL & GAS (USA) INC				ENCANA OIL & GAS (USA) INC																
10/14/2008			·	8/29/2008	10/14/2008	8/27/2008	9/16/2008	9/16/2008	12/30/2008	12/23/2008	12/16/2008	8/20/2008	8/15/2008	8/8/2008	10/3/2008	9/4/2008	7/30/2008	7/29/2008	9/25/2008	9/25/2008
126	126	126	126	126	126	124	126	126	126	126	126	126	126	126	126	126	126	126	126	126
685	713	714	717	715	686	494	259	304	694	705	708	318	317	310	690	563	707	531	702	869
23531	23549	23550	23552	23551	23532	23455	23379	23394	23538	23545	23547	23401	23400	23397	23535	23492	23546	23467	23543	23541

NACOGDOCHES	NACOGDOCHES	NACOGDOCHES	NACOGDOCHES	NACOGDOCHES	NACOGDOCHES	NACOGDOCHES	NACOGDOCHES	SAN AUGUSTINE	SAN AUGUSTINE	SAN AUGUSTINE	SAN AUGUSTINE	SAN AUGUSTINE	SAN AUGUSTINE	SAN AUGUSTINE	SAN AUGUSTINE	SAN AUGUSTINE	SAN AUGUSTINE	SAN AUGUSTINE	SAN AUGUSTINE	
887426.001	884612.000	884593.003	884593.002	884593.001	884592.003	884592.002	884592.001	886222.001	884611.000	887348.002	887348.001	887347.001	887345.001	887344.001	887343.001	887342.004	887342.003	887342.002	887342.001	
WILLIE MAE MURRAY	JAMES B ROBERTS ET UX	JAMES C HARRIS	JEAN LEE DEMENT	PATRICIA LEE ROBERTS ET AL	JEAN LEE DEMENT	VIRGINIA LEE GILLEY	PATRICIA LEE ROBERTS	W A BRIDGES ET AL	USA TX NM 110366	MARCUS W HANKS ET UX	HILLMAN H HANKS ET UX	FAYE NEELY MILLS	ID TEAGLE	WILLIAM H TEAL JR ET UX	TAMMY R JONES	SUE N LEDFORD SMITH	LAQUITA L ELLIOTT	PATSY L BEALL	WILLIE GAY HANKS	
ENCANA OIL & GAS (USA) INC	JB3 REALTY, LLC	ENCANA OIL & GAS (USA) INC	JB3 REALTY, LLC	JB3 REALTY, LLC	JB3 REALTY, LLC	JB3 REALTY, LLC	JB3 REALTY, LLC	D M HENDERSON	LOS CINCO PICADORES LLC	ENCANA OIL & GAS (USA) INC										
11/4/2009	6/12/2008	7/2/2008	5/9/2008	5/9/2008	5/9/2008	5/9/2008	5/9/2008	5/20/1961	6/1/2003	7/24/2008	7/24/2008	7/25/2008	10/2/2008	B/21/200B	9/11/2008	8/12/2008	8/12/2008	8/12/2008	8/17/2008	
31B3	2983	2907	2861	2861	2861	2861	2955	127		126	126	127	126	126	126	126	126	126	126	
292	296	95	27	21	24	20	271	470		308	306	42	56 1	696	550	557	558	559	556	
146568	132006	125831	122200	122198	122199	122197	129686			23396	23395	23571	23490	23539	23481	23486	23487	23488	23485	

(4) INSOFAR AND ONLY INS IN SABINE COUNTY, TEXAS	SABINE	(3) INSOFAR AND	SAN AUGUSTINE	(2) LESS AND EXC	SABINE	SAN AUGUSTINE	(1) LESS AND EXC	NACOGDOCHES	SABINE	SAN AUGUSTINE	SABINE	NACOGDOCHES	NACOGDOCHES
ONLY INSOFAR A Y, TEXAS.	886417.002	ONLY INSOFAR A	886220.001	EPT ANY ACREA		887325.002	EPT ANY ACREA			887325.001	886221.001	887430.000	887426.002, .003
(4) INSOFAR AND ONLY INSOFAR AS LEASE COVERS LANDS <u>INSIDE</u> THE BOUNARIES OF THE P IN SABINE COUNTY, TEXAS.	W A BRIDGES ET AL (4)	IS LEASE COVERS LANDS INSIDE T	W A BRIDGES ET AL (3)	GE SUBJECT TO LEASE LOCATED	evin sy Transition to the state	HENDERSON FAMILY PARTNERSHIP LTD(2)	GE SUBJECT TO LEASE LOCATED			MCGRAW MINERALS LTD (1)	W A BRIDGES ET AL	ELLIS M SOWELL	3 GERALD MORA ET AL
THE BOUNARIES OF THE P C RAGSDALE	D M HENDERSON	(3) INSOFAR AND ONLY INSOFAR AS LEASE COVERS LANDS <u>INSIDE</u> THE BOUNARIES OF THE EDMUND QUIRK	D MHENDERSON	(2) LESS AND EXCEPT ANY ACREAGE SUBJECT TO LEASE LOCATED IN SHELBY COUNTY, TEXAS, WHICH IS	The state of the s	ENCANA OIL & GAS (USA) INC	(1) LESS AND EXCEPT ANY ACREAGE SUBJECT TO LEASE LOCATED IN SHELBY COUNTY, TEXAS, WHICH IS SI			ENCANA OIL & GAS (USA) INC	D M HENDERSON	ENCANA OIL & GAS (USA) INC	ENCANA OIL & GAS (USA) INC
	5/20/1961	QUIRK SURVEY, A-	5/20/1961	(A)		8/27/2008	H IS SPECIFICALLY			8/27/2008	5/20/1961	11/9/2009	11/4/2009
83, AND THE D	33	35, IN SAN AUG	127	' EXCLUDED FI	294	126	, EXCLUDED FI	2997	294	126	33	3183	3183
SURVEY, A-183, AND THE DAVID RENFRO SURVEY, A-1	218	SURVEY, A-35, IN SAN AUGUSTINE COUNTY, TEXAS	562	PECIFICALLY EXCLUDED FROM THIS ASSIGNMENT.	390	496	PECIFICALLY EXCLUDED FROM THIS ASSIGNMENT.	101	377	501	206	288 8	296
SURVEY, A-1		TY, TEXAS.		IGNMENT.	90205	23456	GUMENT.	133006	90204	23457		146567	146569

Property

FILED FOR RECORD AT 50 O'CLOCK ALM

JAN 18 2099

Jan 18 2099

Olerk, County Court, Sabine County

By Pre Lightman

110115

THE STATE OF TEXAS
COUNTY OF SABINE

I HEREBY CERTIFY THAT THIS INSTRUMENT WAS FILED & TIMED STAMPED HEREON BY ME AND WAS DULY RECORDED IN THE VOLUME AND PAGE OF THE NAMED RECORDS OF SABINE COUNTY TEXAS AS STAMPED HEREON BY ME.




RECORDED	$\Gamma \cap \Gamma X$	
<b>VOL</b> 336	PAGE	199
OFFICIAL PUBLIC		
JANICE McDAI	NIEL COU	NTY CLERK

JANICE MEDANIEL COUNTY CLERK
SABINE COUNTY, TEXAS
BY DEPUTY

Juffmon

STATE OF TEXAS
COUNTY OF SAN AUGUSTINE
I hereby certify that this instrument was FILED
on the date and at the time stamped hereon
by me and was duly RECORDED in the
Volume and Page of the Real Property
Records of San Augustine County, Texas.



VOL 0337 PAGE 139